


Concept Drawings for

Pouto Point Wharf

for Kaipara District Council

	CONTENTS							
SHEET	DESCRIPTION	ISSUE DATE	STATUS	REVISION				
1	Wharf Layout	01/03/2022	For information	0				
2	Wharf Head Cross Section	01/03/2022	For information	0				
3	Wharf Long Section	01/03/2022	For information	0				







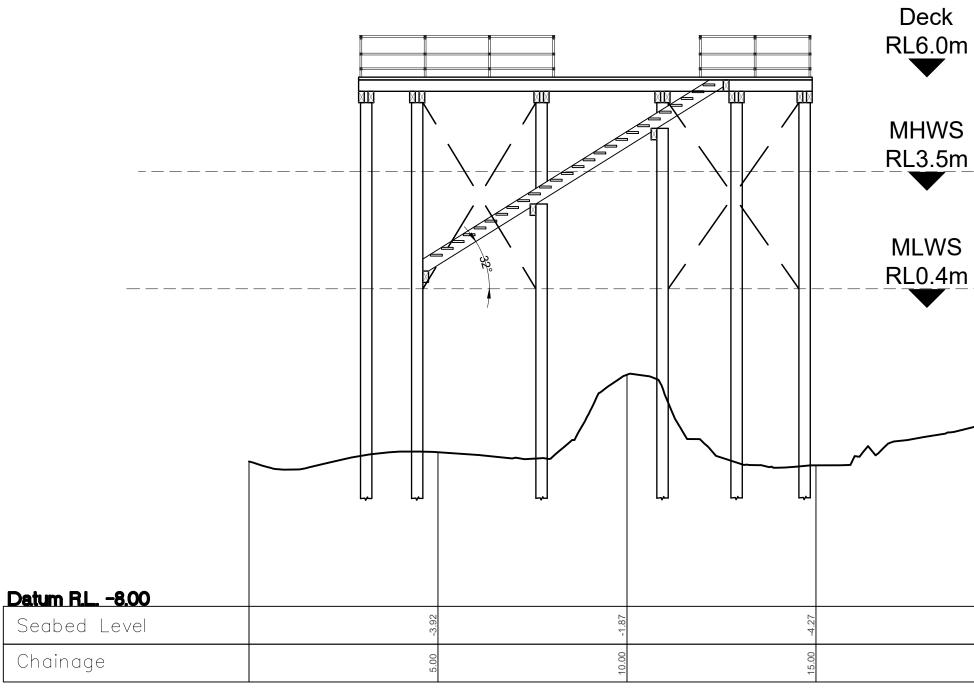
Kaipara District Council Kaipara

CLIENT

PROJECT Pouto Wharf Southern end of Pouto Road Pouto DRAWING TITLE Proposed Wharf location and layout



and a second s		ng at i					
and the second second	Participant and		11				
and the second							
· · · · · · · ·		l'ant					
Server By		The	north	1. 1. 10 1			
de la			2.1.	3 1			
Ser Strange					A		
		e					
the sector of					and the second second		
1 6	Steller the				1 and		
3	8				1.2		
AGIN					Start Start		
						-	
A Start						A mark	
				and in		.71	
0	And the					1. 1. 1. 1. 1. 1. 1. 1. 1. 1. 1. 1. 1. 1. 1. 1. 1. 1	
0	and and a				a state	for by the	
				and a series		· 1. 11	
	(A BA			and for the	16 43	T. A.	
5.011	R		and the second second		S.C. Start	A. K. M.	
1		and the		and the second		1. S. M.	
N						112	
1	and the second		a part 1	and the state		1. 1.3	
				· parting		and and	
		10.00		All States		2 . 5	
					States .	1251	
Sale B			1200	A GAR			
RING 🔜					Cont - Arsing	1. 25	
				i carto	and water		
				la the and	A Martin Contraction	1 the and the	
				Charles and the		1 - 1 - 1 -	
				and and a second			
						مر مر مر مر مازند مرتب مر ماهم	
						1000 - 1000 1000 - 1000 1000 - 1000 1000 - 1000	
						مرد به مراجع مرجع معرف مرجع معرف	
		DESIGN:					
		DRAWN:	AH AH	PROJECT STATU	s: Cor inform	nation	
				PROJECT:	s: for inform	nation	03 REV:



Section A-A

Kaipara District Council Kaipara

CLIENT

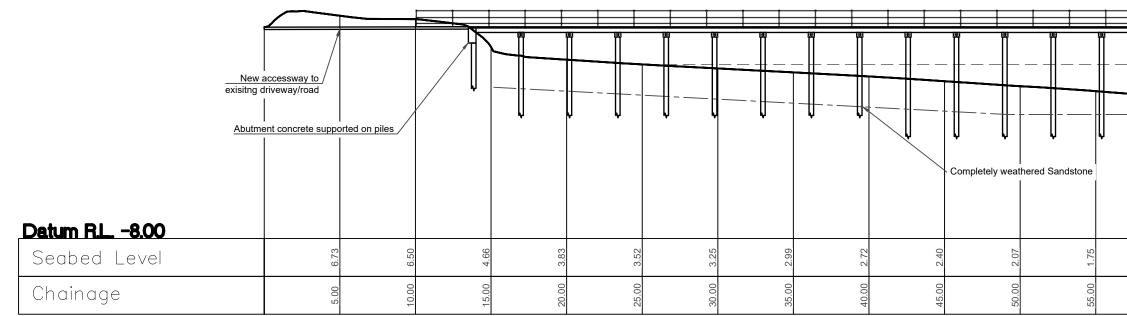
PROJECT Pouto Wharf Southern end of Pouto Road Pouto Proposed Wharf Location and Layout



-3.11	
20.00	

			DESIGN:	AH	PROJECT STATUS: For Consent		
			DRAWN:	AH			
			DATE:	1/03/22	18570	02 of 0	3
			CHECKED:		DRAWING No:		REV:
SION	AH BY	06/02/21 DATE	SCALE A3:	1:100@A3	W02		0

Contractor shall check all dimensions on site prior to work commencing



Section B-B

CLIENT

PROJECT Pouto Wharf Southern end of Pouto Road Pouto Proposed Wharf Location and Layout



Ų	Ų	Ŷ	ųψ		Diagonal bracing both	n ends
1.31		0.47		-5.25	-6. 18	
60.00		65.00		70.00	75.00	
			DESIGN:	AH	PROJECT STATUS:	
			DRAWN:	AH	For Con	SHEET:
			DATE:	1/03/22	18570	03 of 03
		1			100/0	
			CHECKED:		DRAWING No:	REV: 0

Deck RL6.0m

MHWS RL3.5m

MLWS RL0.4m