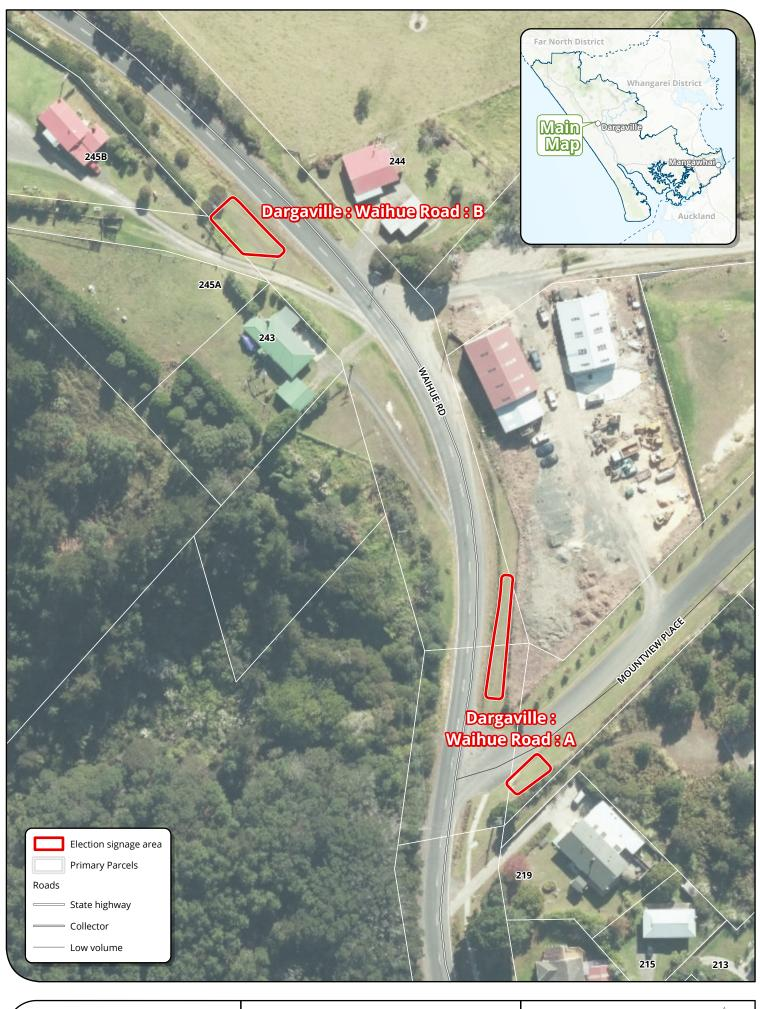
Sign area name	Address	Location	Road	Мар
Dargaville : Carrington Street : A	Opposite 16 Carrington Street	Dargaville	Carrington Street	4
Dargaville : Colville Road : A	1 Colville Road, Dargaville	Dargaville	Colville Road	6
Dargaville : Colville Road : B	91 Colville Road, Dargaville	Dargaville	Colville Road	2
Dargaville : Grey Street : A	Grey Street, Dargaville	Dargaville	Grey Street	5
Dargaville : Jervois Street : A	Corner Jervois Street (SH12) and Carrington Street	Dargaville	Jervois Street	4
Dargaville : Logan Street : A	Corner River Road (SH12) and Logan Street	Dargaville	Logan Street	3
Dargaville : Logan Street : B	Logan Street	Dargaville	Logan Street	3
Dargaville : Logan Street : C	Opposite 148 Logan Street, Dargaville	Dargaville	Logan Street	6
Dargaville : River Road : A	1 River Road (SH12)	Dargaville	River Road	3
Dargaville : State Highway 12 : A	State Highway 12, Dargaville	Dargaville	State Highway 12	5
Dargaville : State Highway 12 : B	State Highway 12, Dargaville	Dargaville	State Highway 12	5
Dargaville : Victoria Street : A	Corner Normanby Street (SH12) and Victoria Street	Dargaville	Victoria Street	3
Dargaville : Victoria Street : B	221 Victoria Street, Dargaville	Dargaville	Victoria Street	5
Dargaville : Victoria Street : C	222 Victoria Street, Dargaville	Dargaville	Victoria Street	5
Dargaville : Waihue Road : A	Corner Waihue Road and Mountview Place	Dargaville	Waihue Road	1
Dargaville : Waihue Road : B	245 Waihue Road	Dargaville	Waihue Road	1
Kaiwaka : Kaiwaka-Mangawhai Road : A	41 Kaiwaka-Mangawhai Road	Kaiwaka	Kaiwaka-Mangawhai Road	21
Kaiwaka : Kaiwaka-Mangawhai Road : B	41 Kaiwaka-Mangawhai Road	Kaiwaka	Kaiwaka-Mangawhai Road	21
Kaiwaka : Kaiwaka-Mangawhai Road : C	98 Kaiwaka-Mangawhai Road	Kaiwaka	Kaiwaka-Mangawhai Road	21
Kaiwaka : Oneriri Road : A	Corner State Highway 1 and Oneriri Road	Kaiwaka	Oneriri Road	20
Kaiwaka : State Highway 1 : A	1830 State Highway 1	Kaiwaka	State Highway 1	18
Kaiwaka : State Highway 1 : B	1837 State Highway 1	Kaiwaka	State Highway 1	18
Kaiwaka : State Highway 1 : C	Opposite 1857 State Highway 1	Kaiwaka	State Highway 1	18
Kaiwaka : State Highway 1 : D	Opposite 1896 State Highway 1	Kaiwaka	State Highway 1	19
Kaiwaka : State Highway 1 : E	State Highway 1	Kaiwaka	State Highway 1	19
Kaiwaka : State Highway 1 : F	1939 State Highway 1	Kaiwaka	State Highway 1	20
Kaiwaka : State Highway 1 : G	Corner State Highway 1 and Kaiwaka-Mangawhai Road	Kaiwaka	State Highway 1	20

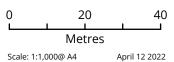
Kaiwaka : State Highway 1 : H	1971 State Highway 1	Kaiwaka	State Highway 1	20
Mangawhai : Cove Road : A	1799 Cove Road	Mangawhai	Cove Road	28
Mangawhai : Cove Road : B	Cove Road opposite Tangaroa Road	Mangawhai	Cove Road	28
Mangawhai : Cove Road : C	Corner Cove Road and Tangaroa Road	Mangawhai	Cove Road	28
Mangawhai : Cove Road : D	Cove Road opposite Pigeonwood Place	Mangawhai	Cove Road	27
Mangawhai : Moir Street : A	96 Moir Street	Mangawhai	Moir Street	23
Mangawhai : Moir Street : B	Opposite 104 Moir Street	Mangawhai	Moir Street	23
Mangawhai : Moir Street : C	Corner Tara Road and Moir Street	Mangawhai	Moir Street	23
Mangawhai : Molesworth Drive : A	18 Molesworth Drive	Mangawhai	Molesworth Drive	24
Mangawhai : Molesworth Drive : B	Corner Old Waipu Road and Molesworth Drive	Mangawhai	Molesworth Drive	24
Mangawhai : Molesworth Drive : C	Corner Molesworth Drive and Moir Point Road	Mangawhai	Molesworth Drive	25
Mangawhai : Molesworth Drive : D	221 Molesworth Drive	Mangawhai	Molesworth Drive	25
Mangawhai : Molesworth Drive : E	Molesworth Drive opposite Awatea Street	Mangawhai	Molesworth Drive	25
Mangawhai : Molesworth Drive : F	Opposite 258 Molesworth Drive	Mangawhai	Molesworth Drive	26
Mangawhai : Molesworth Drive : G	278-288 Molesworth Drive	Mangawhai	Molesworth Drive	26
Mangawhai : Tomarata Road : A	Tomarata Road	Mangawhai	Tomarata Road	22
Mangawhai : Tomarata Road : B	Corner Tomarata Road and Coal Hill Road	Mangawhai	Tomarata Road	22
Matakohe : Matakohe East Road : A	Opposite 16 Matakohe East Road	Matakohe	Matakohe East Road	10
Maungaturoto : Hurndall Street East : A	43 Hurndall Street East (SH12)	Maungaturoto	Hurndall Street East	17
Maungaturoto : Hurndall Street East : B	Corner View Street and Hurndall Street East (SH12)	Maungaturoto	Hurndall Street East	16
Maungaturoto : Hurndall Street East : C	90 Hurndall Street East (SH12)	Maungaturoto	Hurndall Street East	16
Maungaturoto : Hurndall Street East : D	122 Hurndall Street East (SH12)	Maungaturoto	Hurndall Street East	16
Maungaturoto : Hurndall Street West : A	Hurndall Street West (SH12)	Maungaturoto	Hurndall Street West	15
Paparoa : Paparoa Valley Road : A	Corner School House Lane and Paparoa Valley Road (SH12)	Paparoa	Paparoa Valley Road	14
Paparoa : Paparoa Valley Road : B	Corner Paparoa-Oakleigh Road and Paparoa Valley Road (SH12)	Paparoa	Paparoa Valley Road	14
Paparoa : Paparoa Valley Road : C	1974 Paparoa Valley Road (SH12)	Paparoa	Paparoa Valley Road	14
Paparoa : Paparoa Valley Road : D	The Landning, Paparoa Valley Road (SH12)	Paparoa	Paparoa Valley Road	13
Paparoa : Paparoa Valley Road : E	2039 Paparoa Valley Road	Paparoa	Paparoa Valley Road	13
Ruawai : Jellicoe Road : A	21 Jellicoe Road (SH12)	Ruawai	Jellicoe Road	9
Ruawai : State Highway 12 : A	Opposite 4375 State Highway 12	Ruawai	State Highway 12	8

Te Kopuru : Pouto Road : A	Pouto Road opposite West Coast Road	Te Kopuru	Pouto Road	7
Te Kopuru : Pouto Road : B	Opposite 996 Pouto Road	Te Kopuru	Pouto Road	7
Te Kopuru : Pouto Road : C	1021 Pouto Road	Te Kopuru	Pouto Road	7
Te Kopuru: West Coast Road: A	2 West Coast Road	Te Kopuru	West Coast Road	7
Te Kopuru : West Coast Road : B	Corner West Coast Road and Pouto Road	Te Kopuru	West Coast Road	7
Tinopai : Komiti Road : A	Opposite 60 Komiti Road	Tinopai	Komiti Road	11
Tinopai : Komiti Road : B	Komiti Road opposite Padget Lane	Tinopai	Komiti Road	11
Tinopai : Komiti Road : C	89 Komiti Road	Tinopai	Komiti Road	11
Tinopai : Ngatoto Road : A	Corner Komiti Road and Ngatoto Road	Tinopai	Ngatoto Road	12





Local Government Elections 2022 Elections Signage Areas Map 1 of 28

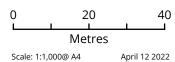


(C) Grown Copyright Reserved. Although this information is believed to be reliable, no warranty, expresse or implied, is made regarding the accuracy, adequacy, completeness, legality, reliability, or usefulness or any information, either isolated or in the aggregate. The information is provided "as is". All warranties any kind, express or implied, are disclaimed. Changes may be pendically made to the information.

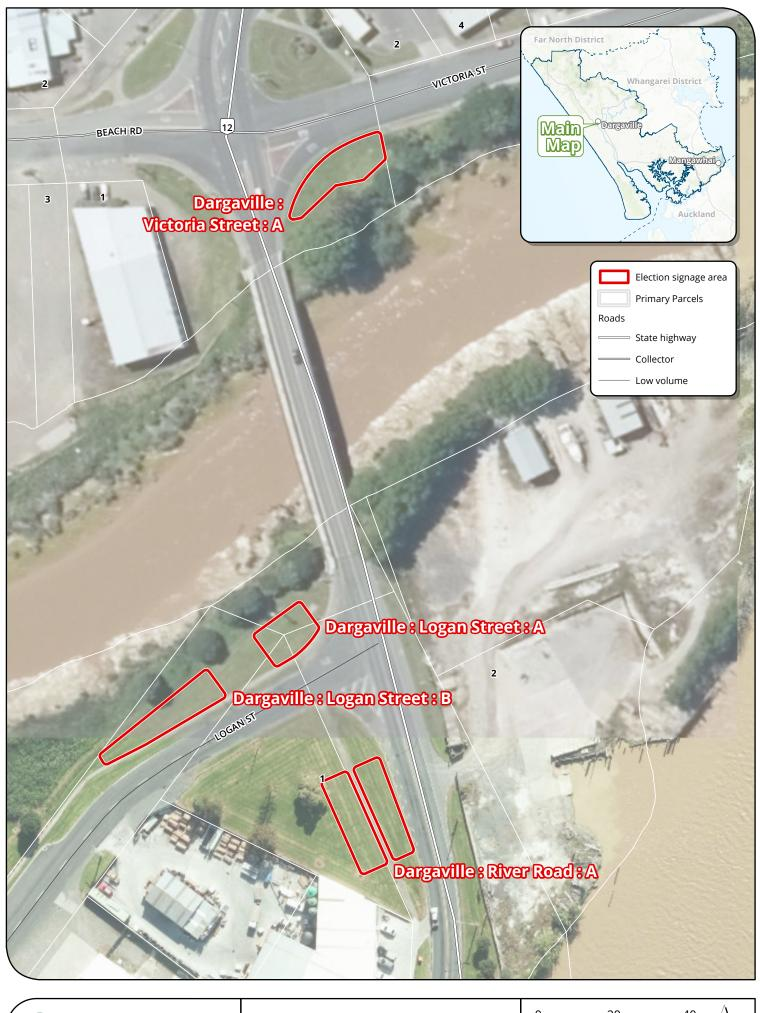




Local Government Elections 2022 Elections Signage Areas Map 2 of 28

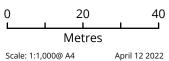


(C) Grown Copyright Reserved. Although this information is believed to be reliable, no warranty, expresse or implied, is made regarding the accuracy, adequacy, completeness, legality, reliability, or usefulness i any information, either isolated or in the aggregate. The information is provided "as is". All warranties any kind. express or implied, are disclaimed. Changes may be periodically made to the information.





Local Government Elections 2022 Elections Signage Areas Map 3 of 28

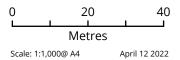


Crown Copyright Reserved. Although this information is believed to be reliable, no warranty, expres implied, is made regarding the accuracy, adequacy, completeness, legality, reliability, or usefulness y information, either isolated or in the aggregate. The information is provided "as is". All warrantion kind, express or implied, are disclaimed. Changes may be pendically made to the information.

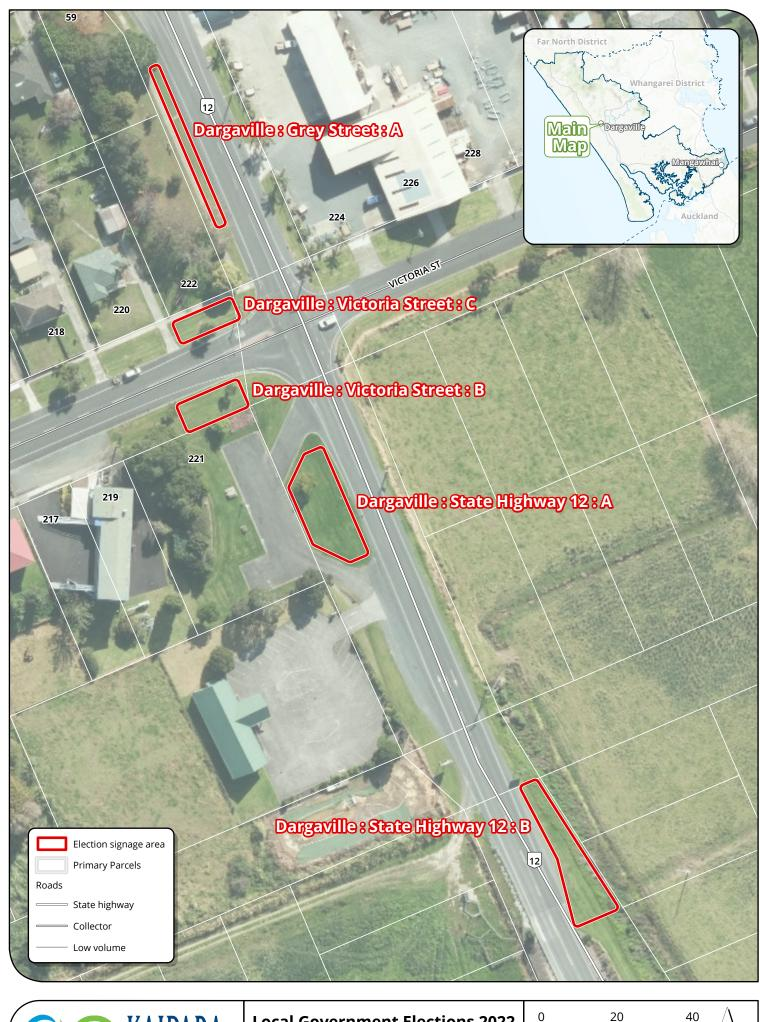




Local Government Elections 2022 Elections Signage Areas Map 4 of 28

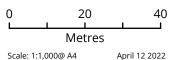


(C) Crown Copyright Reserved. Although this information is believed to be reliable, no warranty, express or implied, is made regarding the accuracy, adequacy, completeness, legality, reliability, or usefulness any information, either isolated or in the aggregate. The information is provided "as is". All warranties any kind, express or implied, are disciamed. Changes may be periodically made to the information.





Local Government Elections 2022 Elections Signage Areas Map 5 of 28

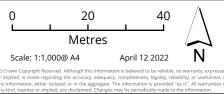


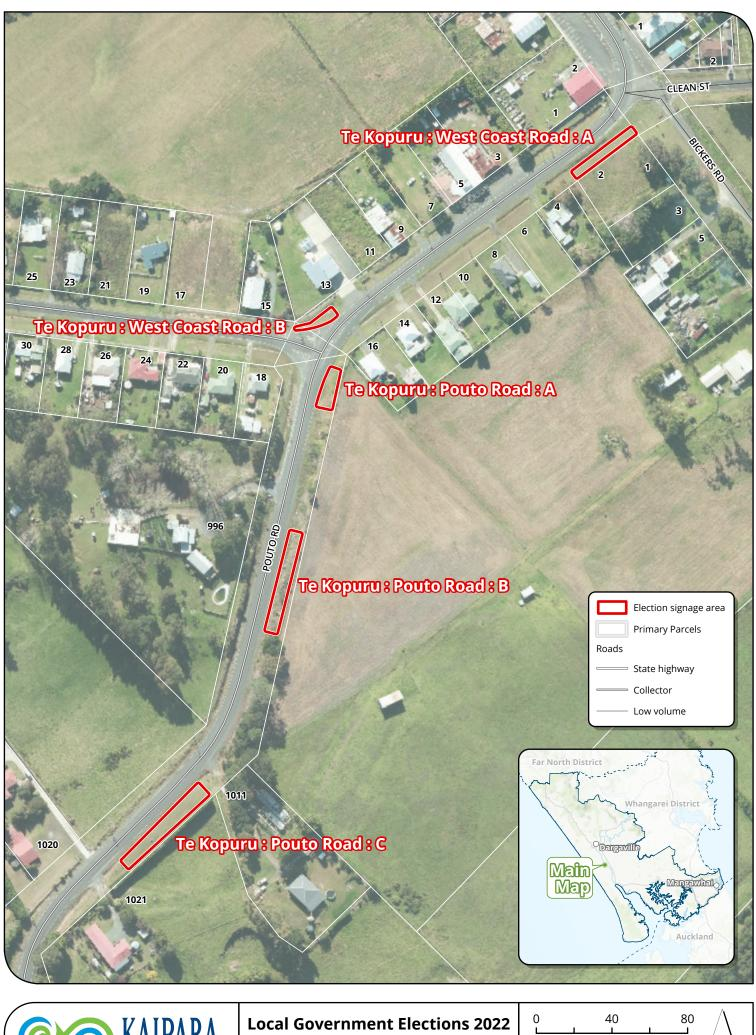
(C) Crown Copyright Reserved. Although this information is believed to be reliable, no warranty, express or implied, is made regarding the accuracy, adequacy, completeness, legality, reliability, or usefulness any information, either isolated or in the aggregate. The information is provided "as is". All warranties any kind, express or implied, are disclaimed. Changes may be periodically made to the information.





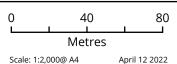
Local Government Elections 2022
Elections Signage Areas
Map 6 of 28








Elections Signage Areas Map 7 of 28







Local Government Elections 2022 Elections Signage Areas Map 8 of 28

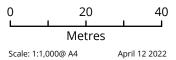


(C) Crown Copyright Reserved. Although this information is believed to be reliable, no warranty, express or implied, is made regarding the accuracy, adequacy, completeness, legality, reliability, or usefulness any information, either isolated or in the aggregate. The information is provided "as is". All warranties any kind, express or implied, are disclaimed. Changes may be periodically made to the information.





Local Government Elections 2022 Elections Signage Areas Map 9 of 28

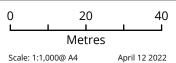


(C) Crown Copyright Reserved. Although this information is believed to be reliable, no warranty, express or implied, is made regarding the accuracy, adequacy, completeness, legality, reliability, or usefulness any information, either isolated or in the aggregate. The information is provided "as is". All warranty any kind, express or implied, are disclaimed. Changes may be periodically made to the information.

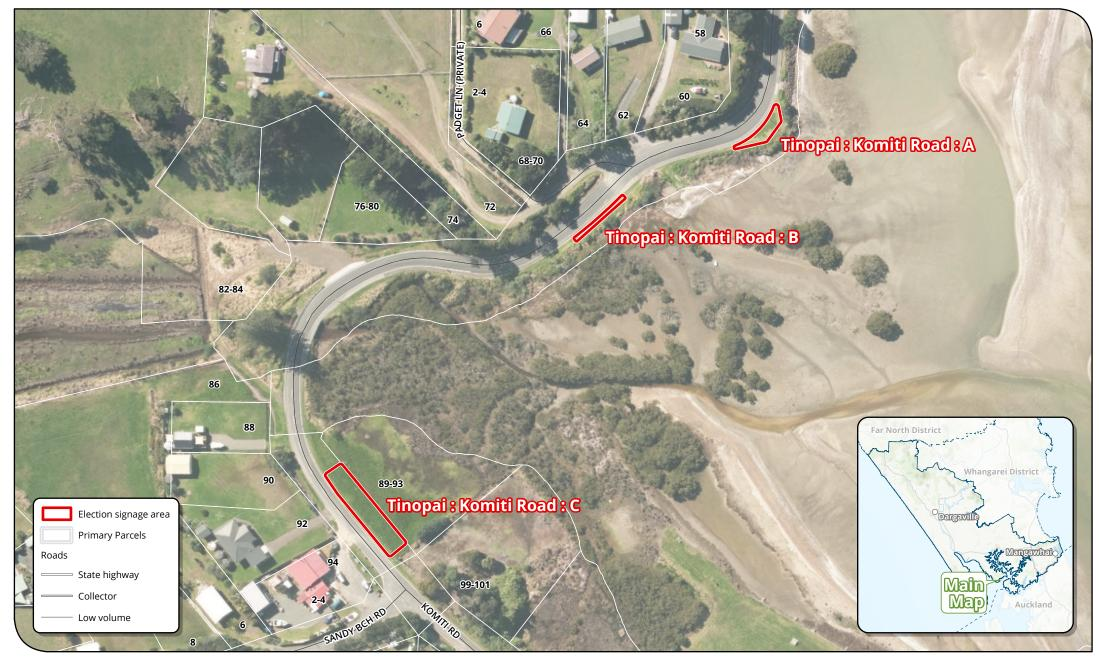




Local Government Elections 2022 Elections Signage Areas Map 10 of 28




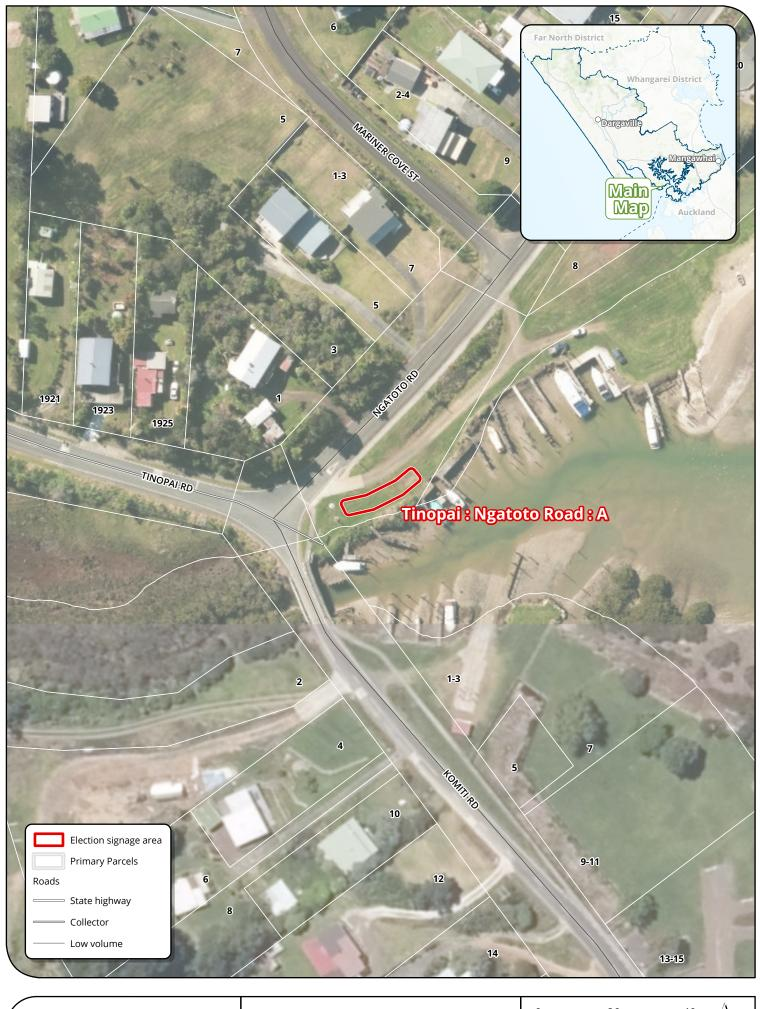
(C) Crown Copyright Reserved. Although this information is believed to be reliable, no warranty, express or implied, is made regarding the accuracy, adequacy, completeness, legality, reliability, or usefulness any information, either isolated or in the agregate. The information is provided "as is". All warranties any kind, express or implied, are disclaimed. Changes may be periodically made to the information.





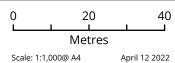
Local Government Elections 2022 Elections Signage Areas Map 11 of 28





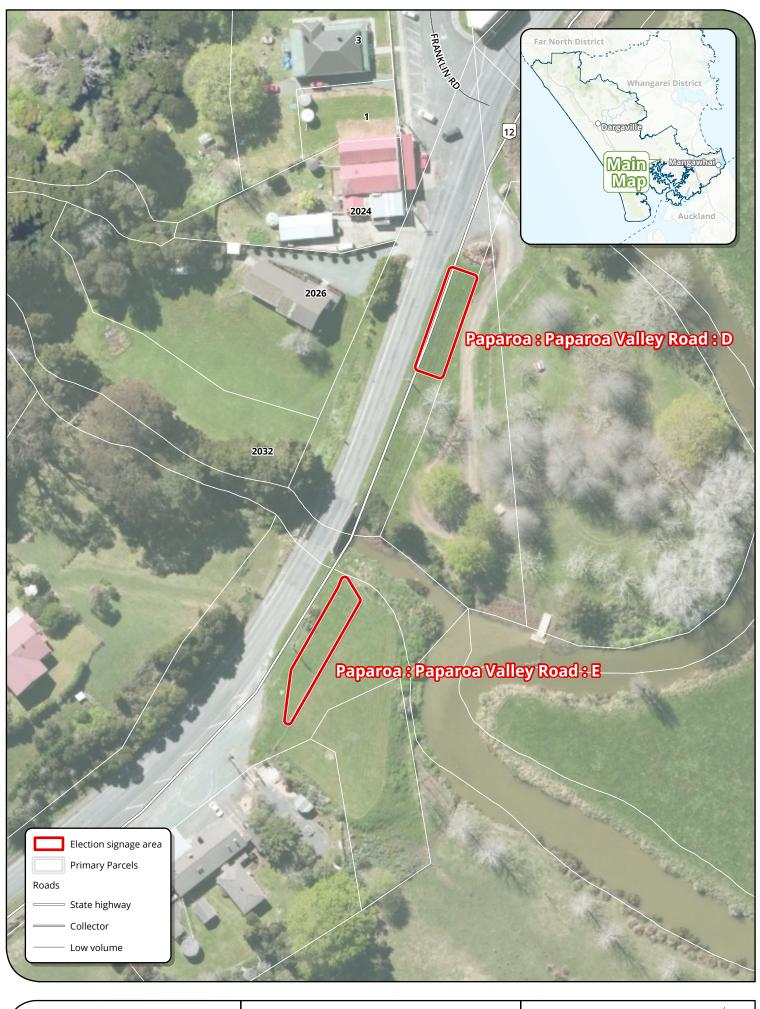


Local Government Elections 2022 Elections Signage Areas Map 12 of 28




Scale: 1:1,000@ A4 April 12 2022 IN

Crown Copyright Reserved. Although this information is believed to be reliable, no warrany, express
rimplied. Is made regarding the accuracy, adequacy, completeness, legality, reliability, or usefulness
ny information, either isolated or in the aggregate. The information is provided "as is". All warranties
ny independent or imitied as deficienced. Chances may be neptically made to the information
is indicated to the information.





Local Government Elections 2022 Elections Signage Areas Map 13 of 28




(C) Crown Copyright Reserved. Although this information is believed to be reliable, no warranty, express or implied, is made regarding the accuracy, adequacy, completeness, legality, reliability, or usefulness any information, either isolated or in the aggregate. The information is provided "as is". All warranties any kind, express or implied, are desciamed. Changes may be periodically made to the information.





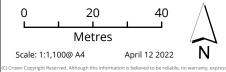
Local Government Elections 2022
Elections Signage Areas
Map 14 of 28

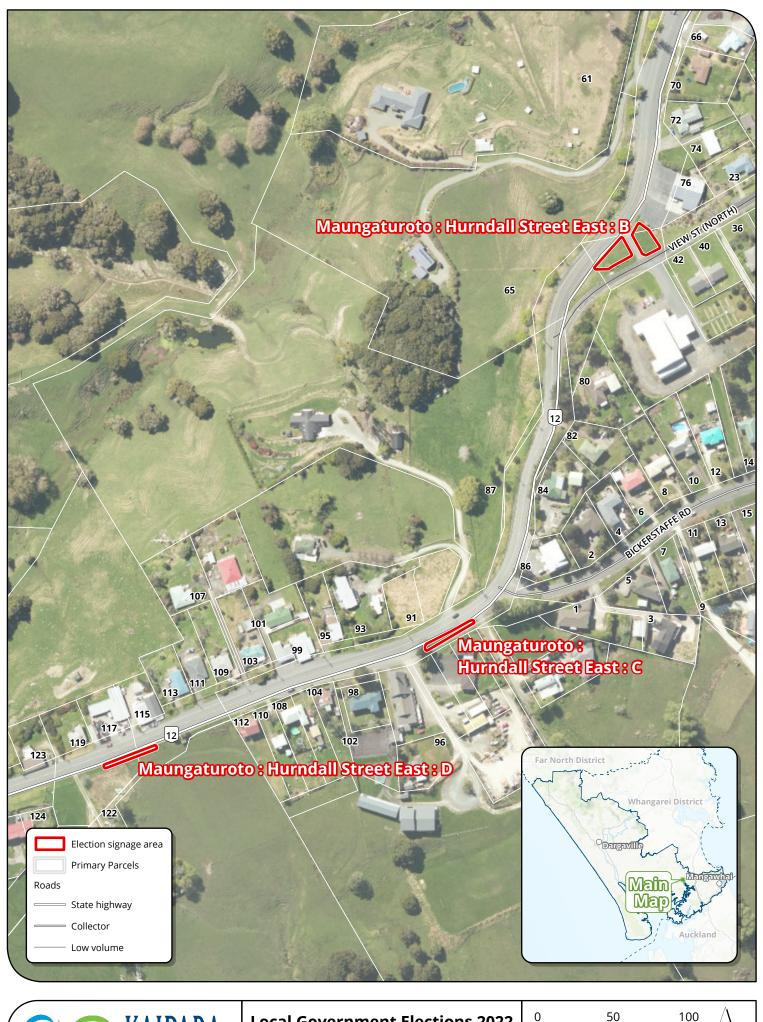







Local Government Elections 2022 Elections Signage Areas Map 15 of 28







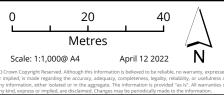
Local Government Elections 2022 Elections Signage Areas Map 16 of 28

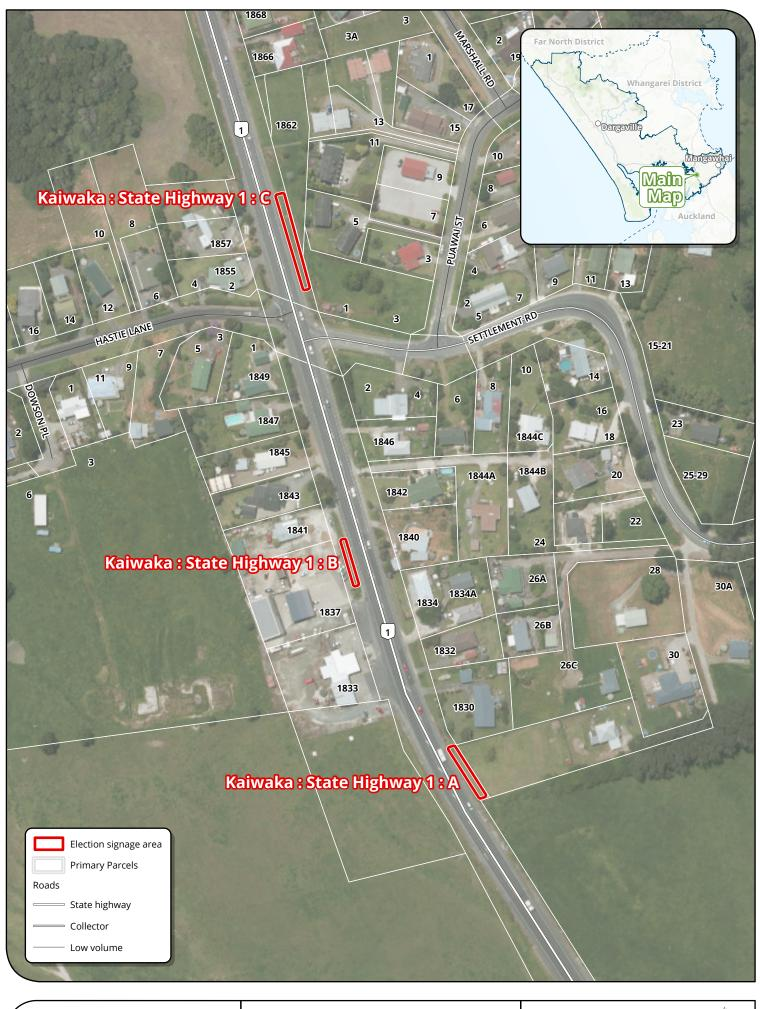






Local Government Elections 2022
Elections Signage Areas
Map 17 of 28

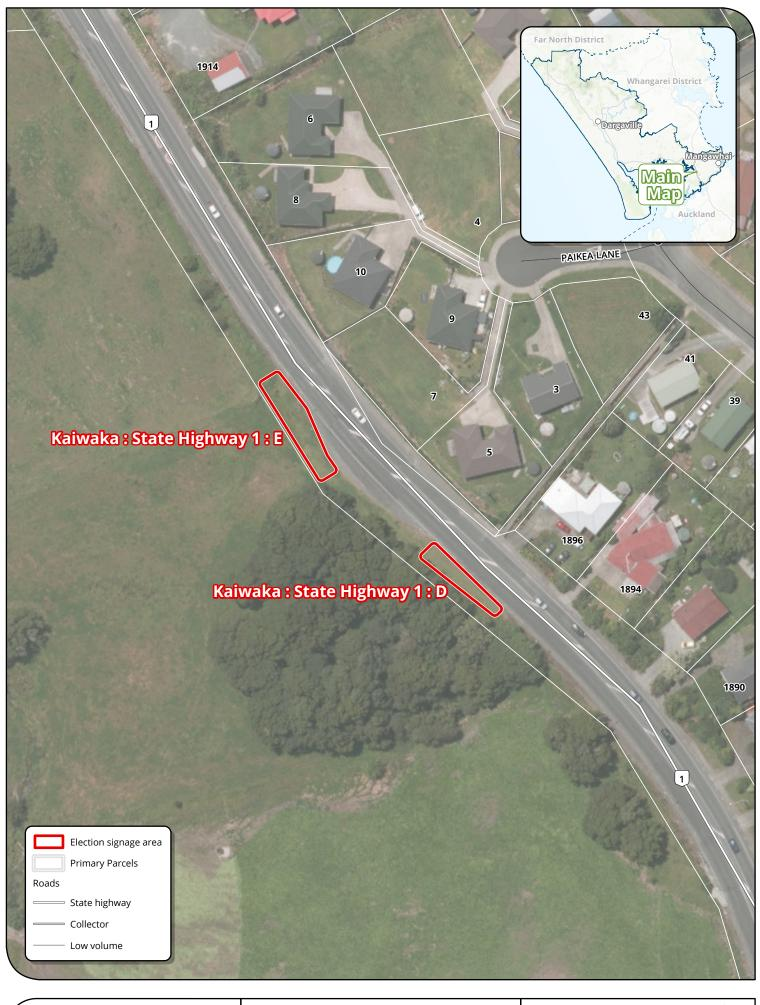






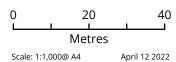
Local Government Elections 2022 Elections Signage Areas Map 18 of 28 0 40 80 Metres Scale: 1:2,000@ A4 April 12 2022

(C) Crown Copyright Reserved. Although this information is believed to be reliable, no warranty, express or implied, is made regarding the accuracy, adequacy, completeness, legality, reliability, or usefulness any information, either isolated or in the aggregate. The information is provided "as is". All warranties any kind, express or implied, are designed, changes may be periodically made to the information.

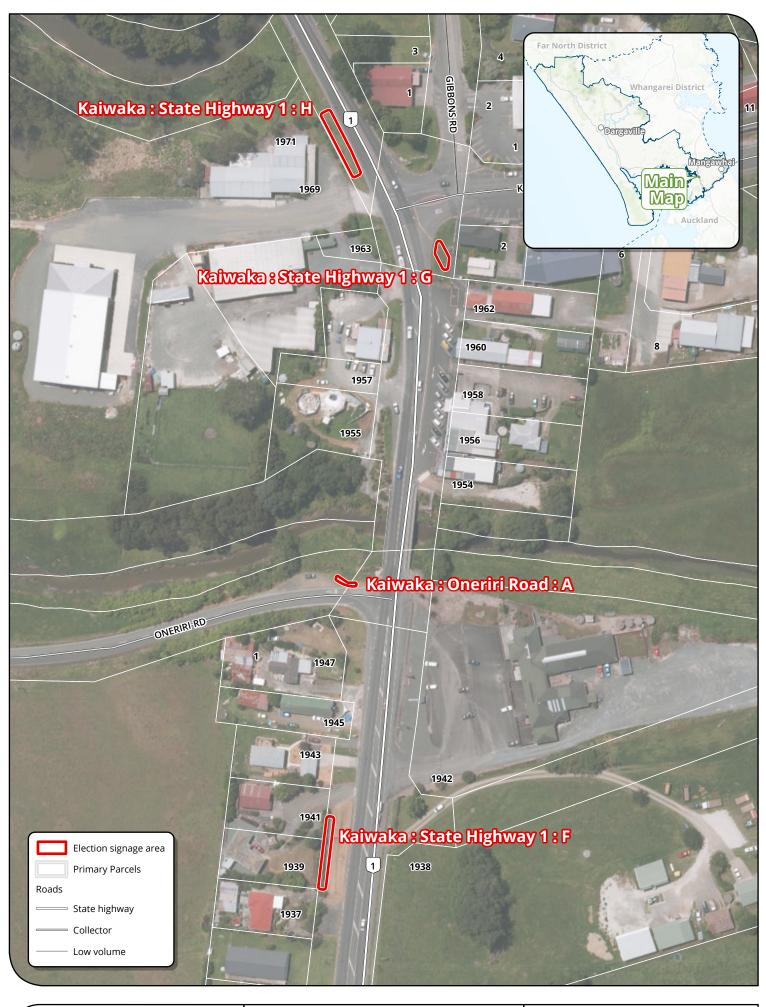




Local Government Elections 2022 Elections Signage Areas Map 19 of 28

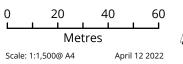


Grown Copyright Reserved. Although this information is believed to be reliable, no warranty, express r implied, is made regarding the accuracy, adequacy, completeness, legality, reliability, or usefulness in ry information, either isolated or in the aggregate. The information is provided "as is". All warranties





Local Government Elections 2022 Elections Signage Areas Map 20 of 28

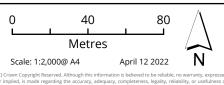


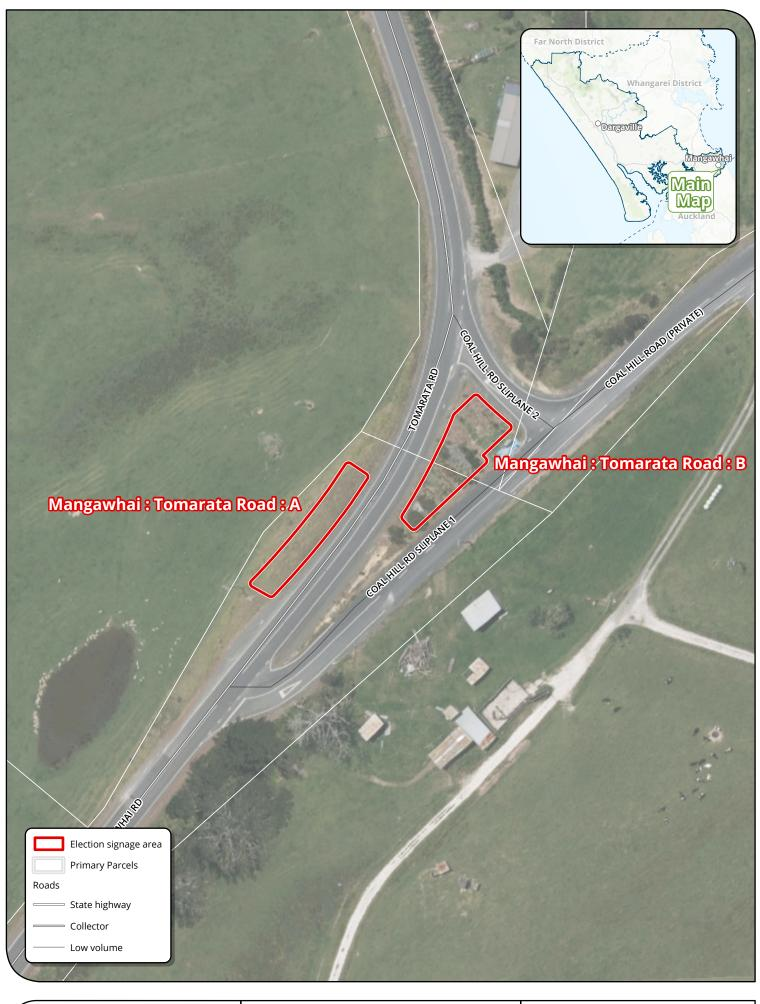
(C) Crown Copyright Reserved. Although this information is believed to be reliable, no warranty, expresses or implied, is made regarding the accuracy, adequacy, completeness, legality, reliability, or usefulness or any information, either isolated or in the aggregate. The information is provided "as is". All warranties or any kind, express or implied, are disclaimed. Changes may be periodically made to the information.





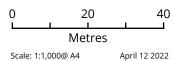
Local Government Elections 2022
Elections Signage Areas
Map 21 of 28







Local Government Elections 2022 Elections Signage Areas Map 22 of 28

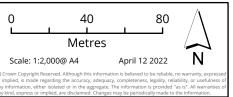


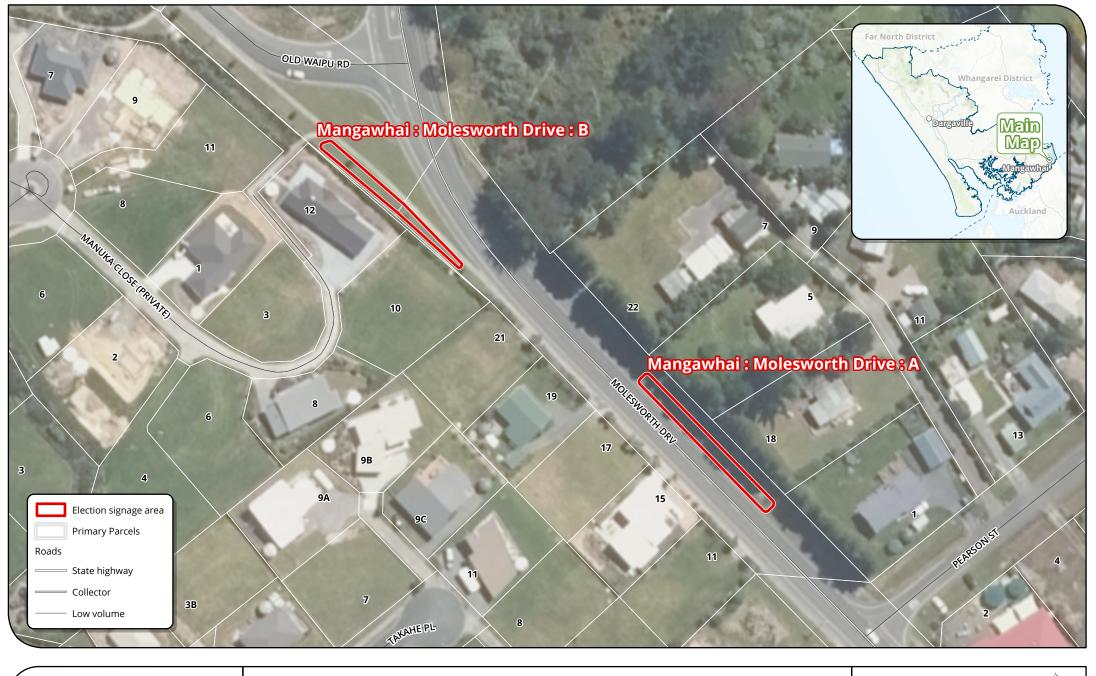
(C) Crown Copyright Reserved. Although this information is believed to be reliable, no warranty, express or implied, is made regarding the accuracy, adequacy, completeness, legality, reliability, or usefulness any information, either isolated or in the aggregate. The information is provided "as is". All warranties any kind, express or implied, are disclaimed. Changes may be periodically made to the information.





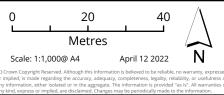
Local Government Elections 2022
Elections Signage Areas
Map 23 of 28

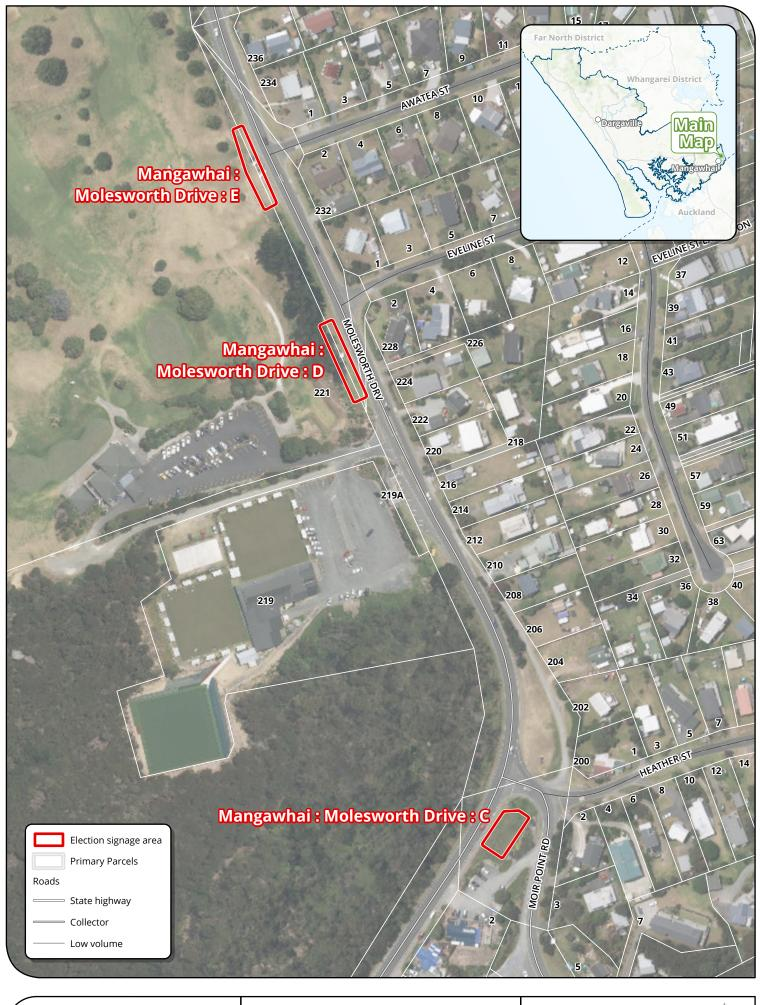






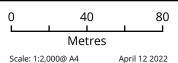
Local Government Elections 2022 Elections Signage Areas Map 24 of 28



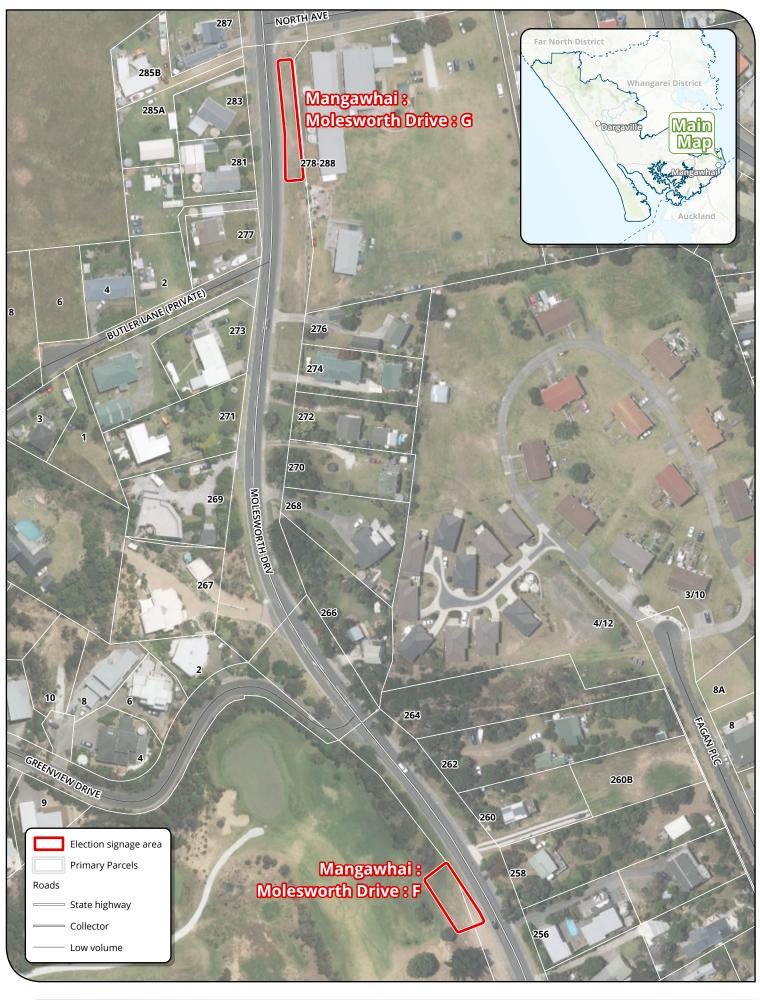




Local Government Elections 2022 Elections Signage Areas Map 25 of 28




.) Crown Copyright Reserved. Although this information is believed to be reliable, no warranty, expresser ir implied, is made regarding the accuracy, adequacy, completeness, legality, reliability, or usefulness in yinformation, either isolated or in the aggregate. The information is provided "as is". All warranties my kind, express or implied, are disclaimed. Changes may be periodically made to the information.

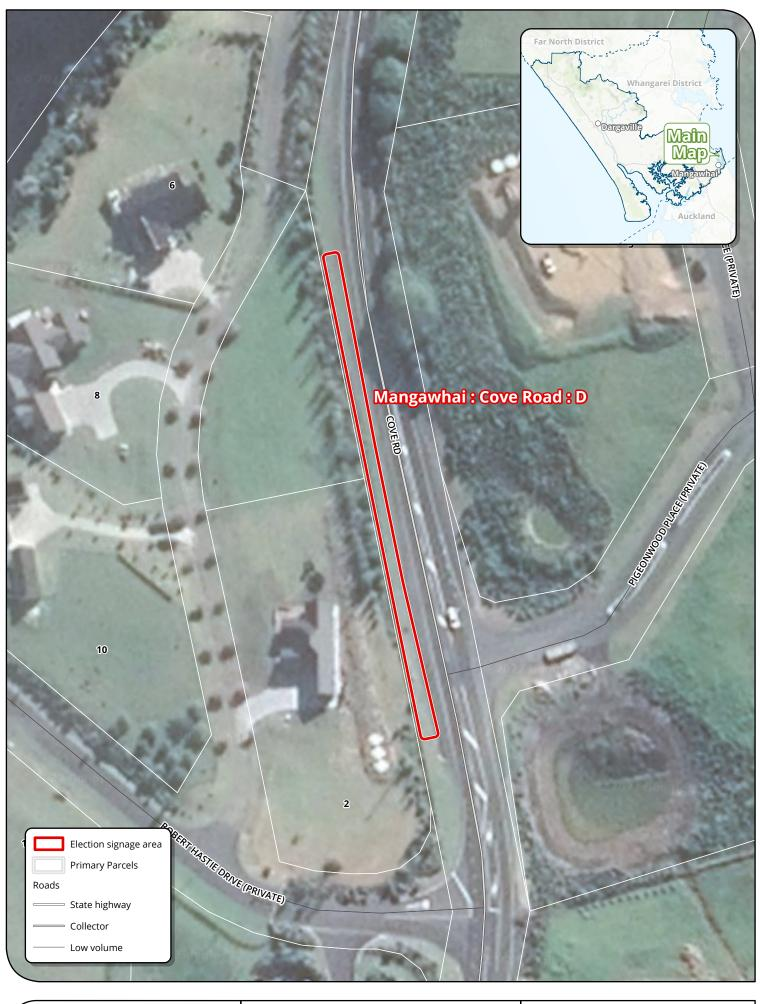




Local Government Elections 2022 Elections Signage Areas Map 26 of 28

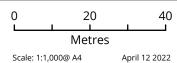


(C) Crown Copyright Reserved. Although this information is believed to be reliable, no warranty, express or implied, is made regarding the accuracy, adequacy, completeness, legality, reliability, or usefulness any information, either isolated or in the aggregate. The information is provided "as is". All warranties any kind, express or implied, are discisiended. Changes may be periodically made to the information.

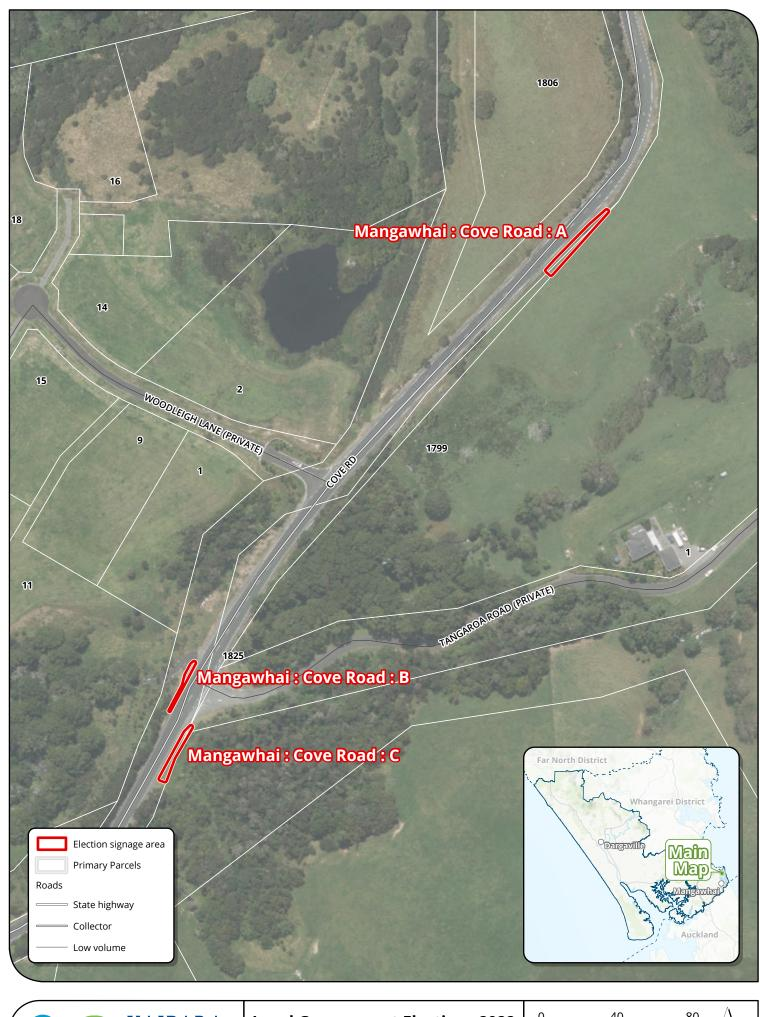




Local Government Elections 2022 Elections Signage Areas Map 27 of 28



(C) Crown Copyright Reserved. Although this information is believed to be reliable, no warranty, express or implied, is made regarding the accuracy, adequacy, completeness, legality, reliability, or usefulness any information, either isolated or in the aggregate. The information is provided "as is". All warranty any kind, express or implied, are disclaimed. Changes may be periodically made to the information.





Local Government Elections 2022 Elections Signage Areas Map 28 of 28

